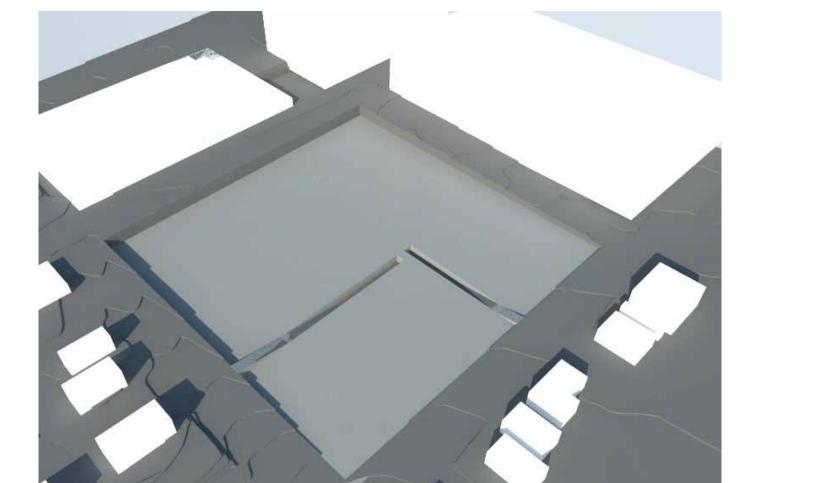

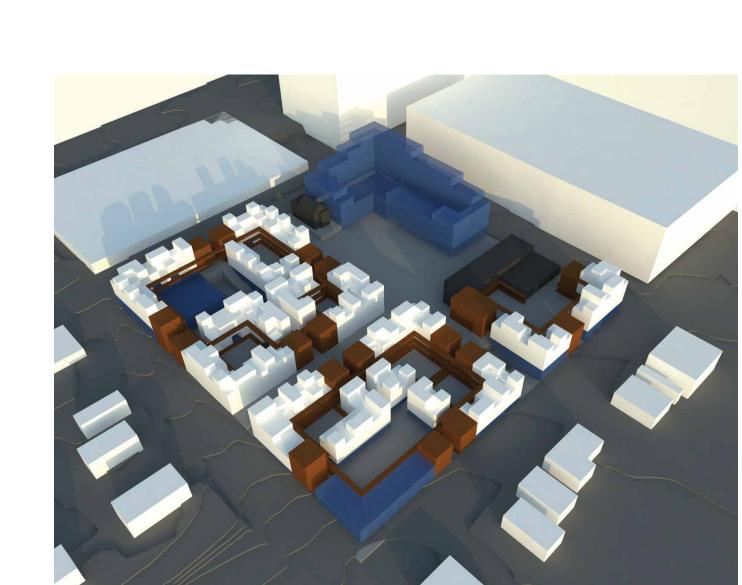
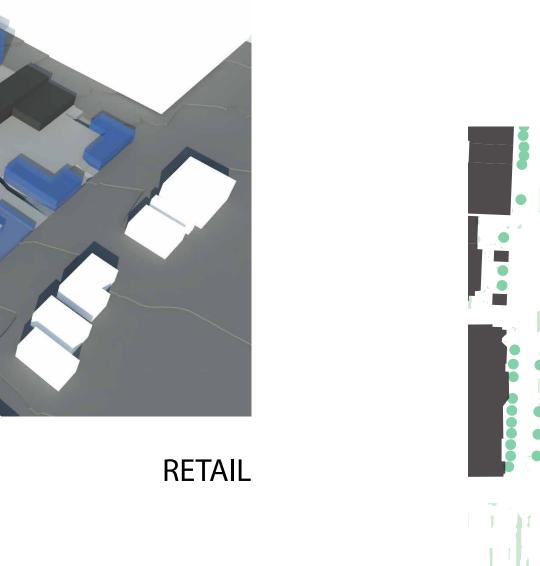
### MIXING PROGRAM



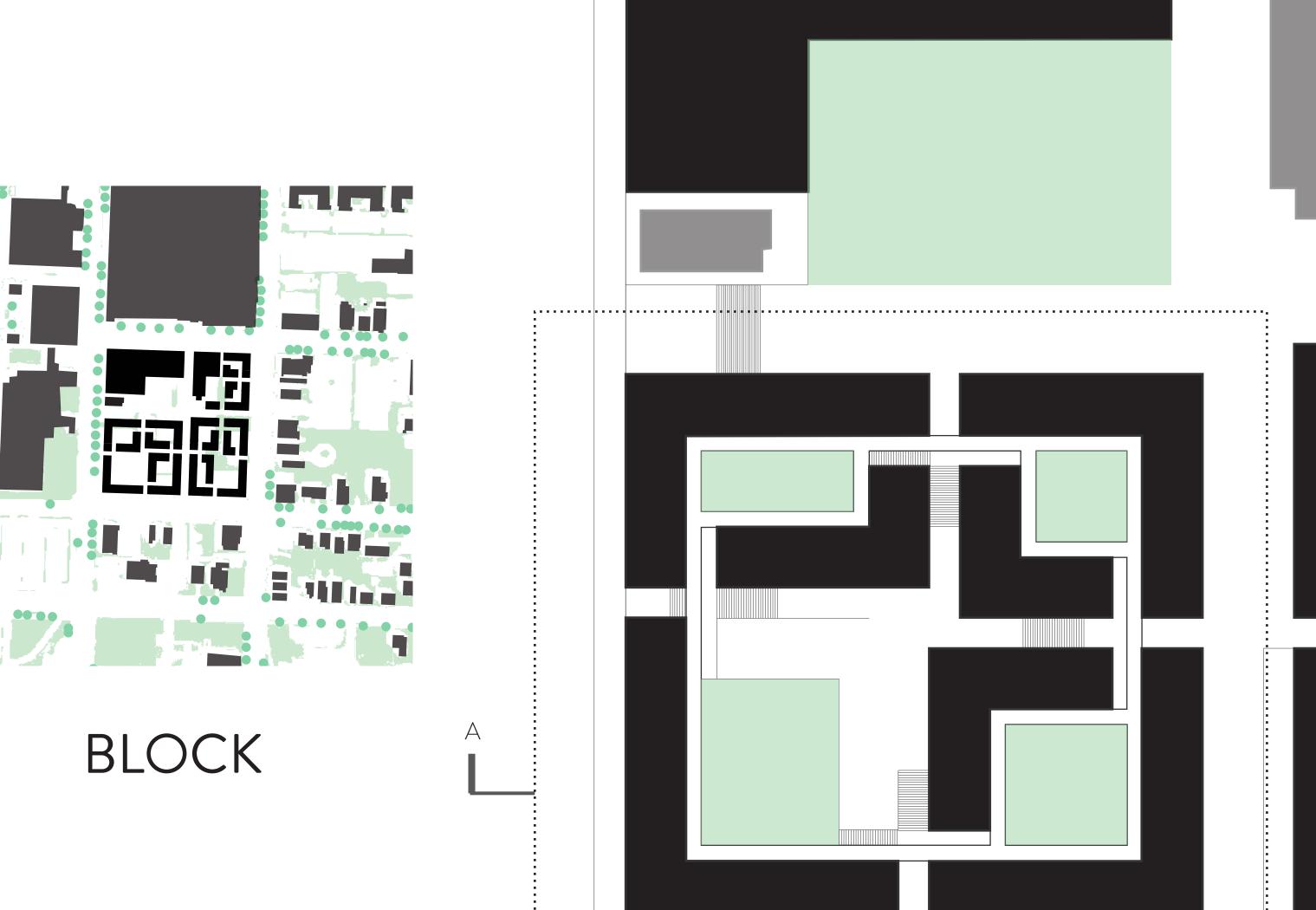
MIXING HOUSING TYPES

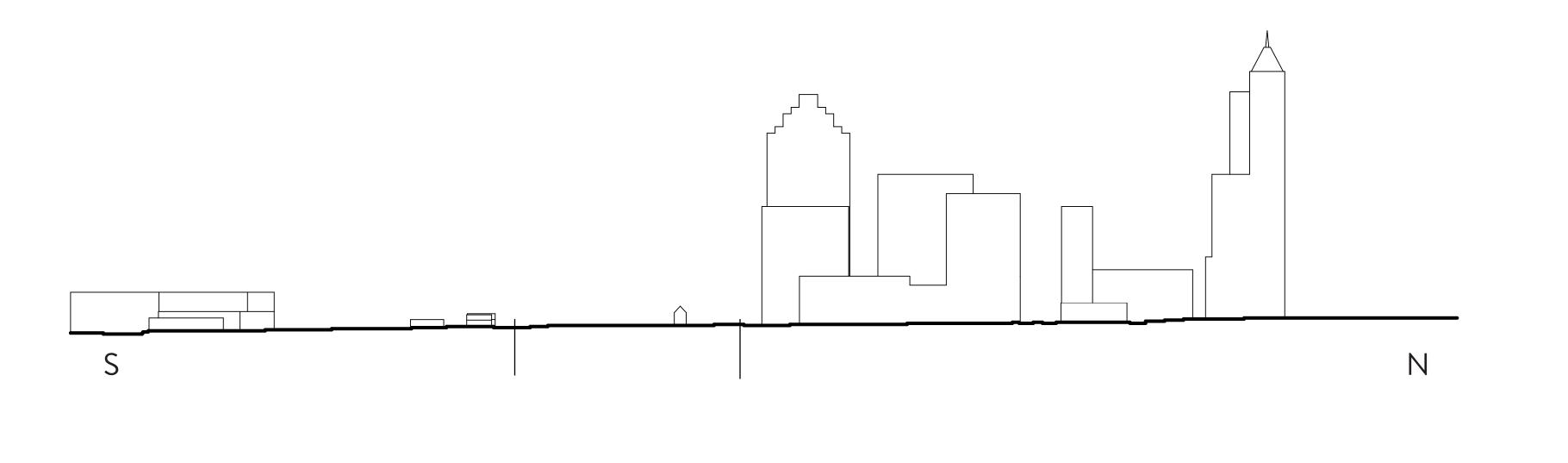









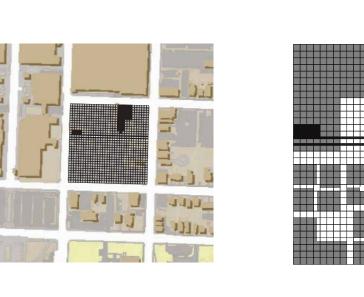


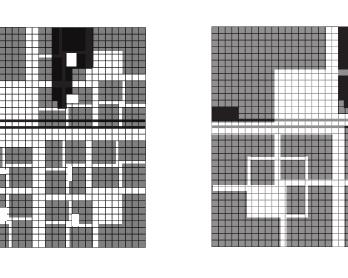

















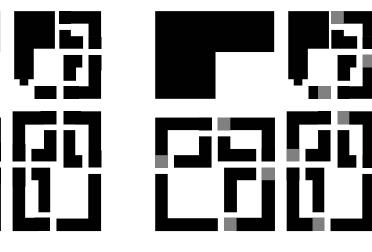



















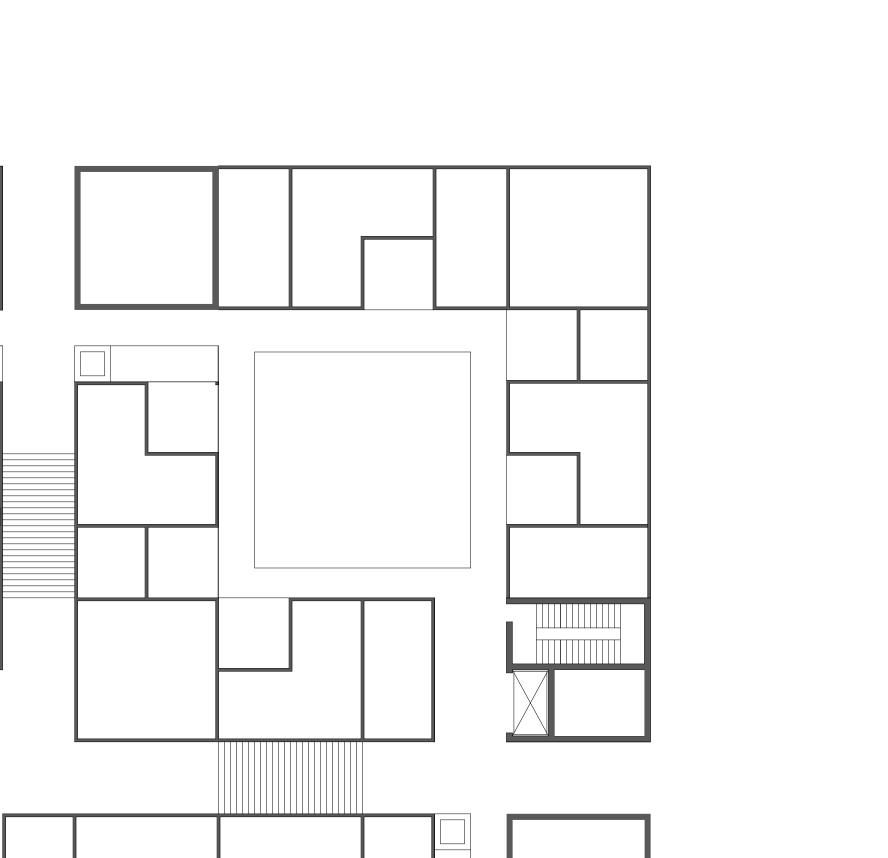


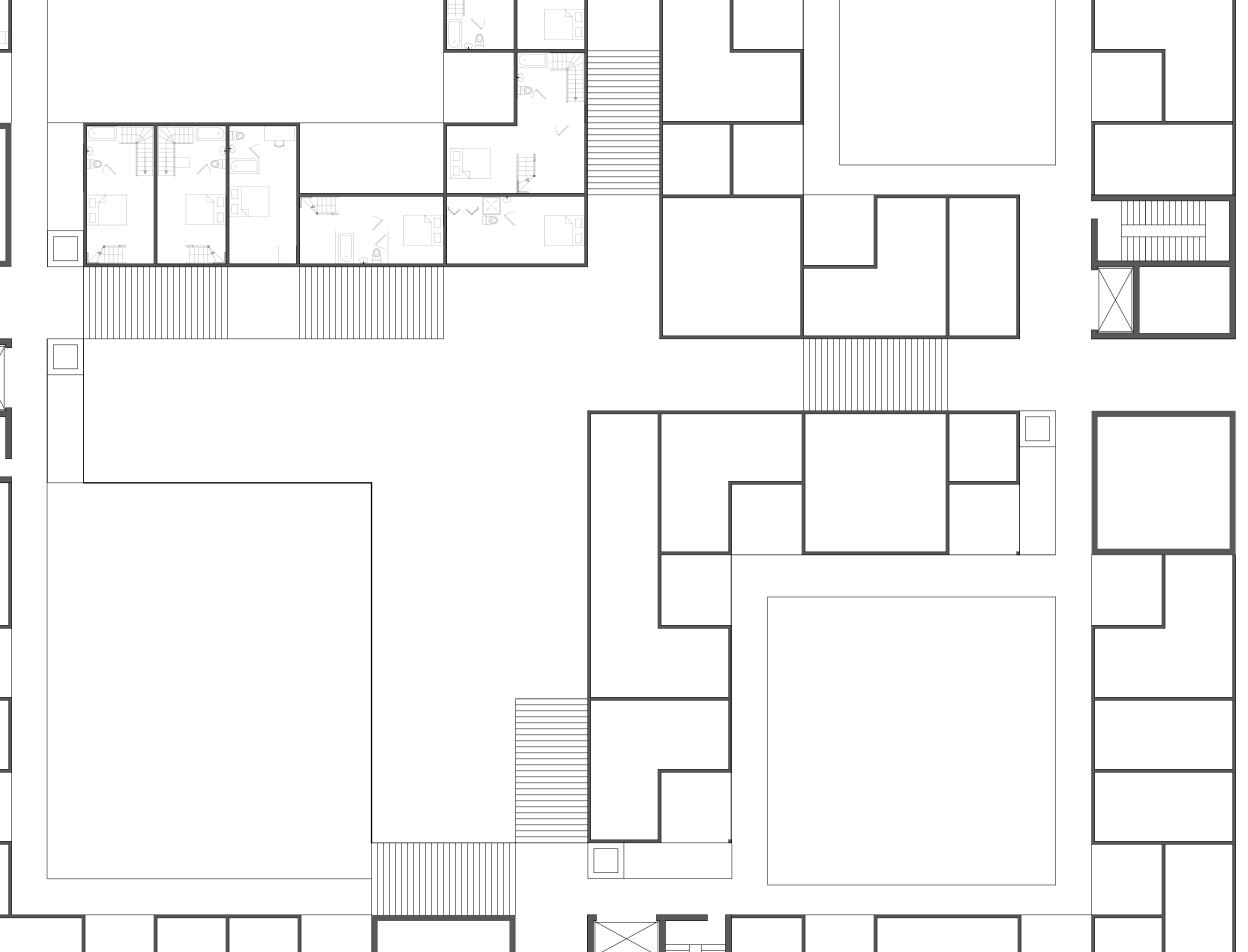


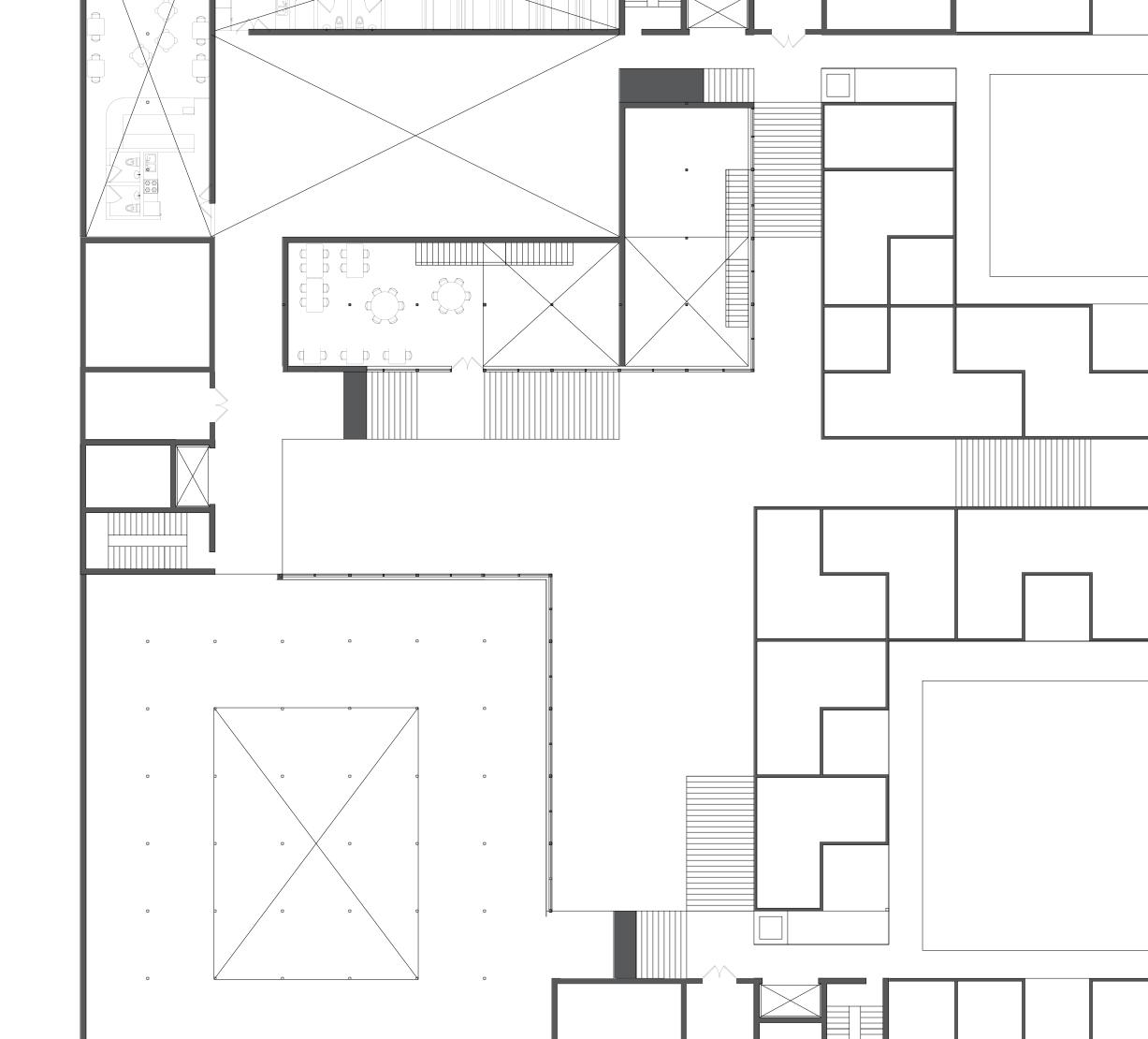


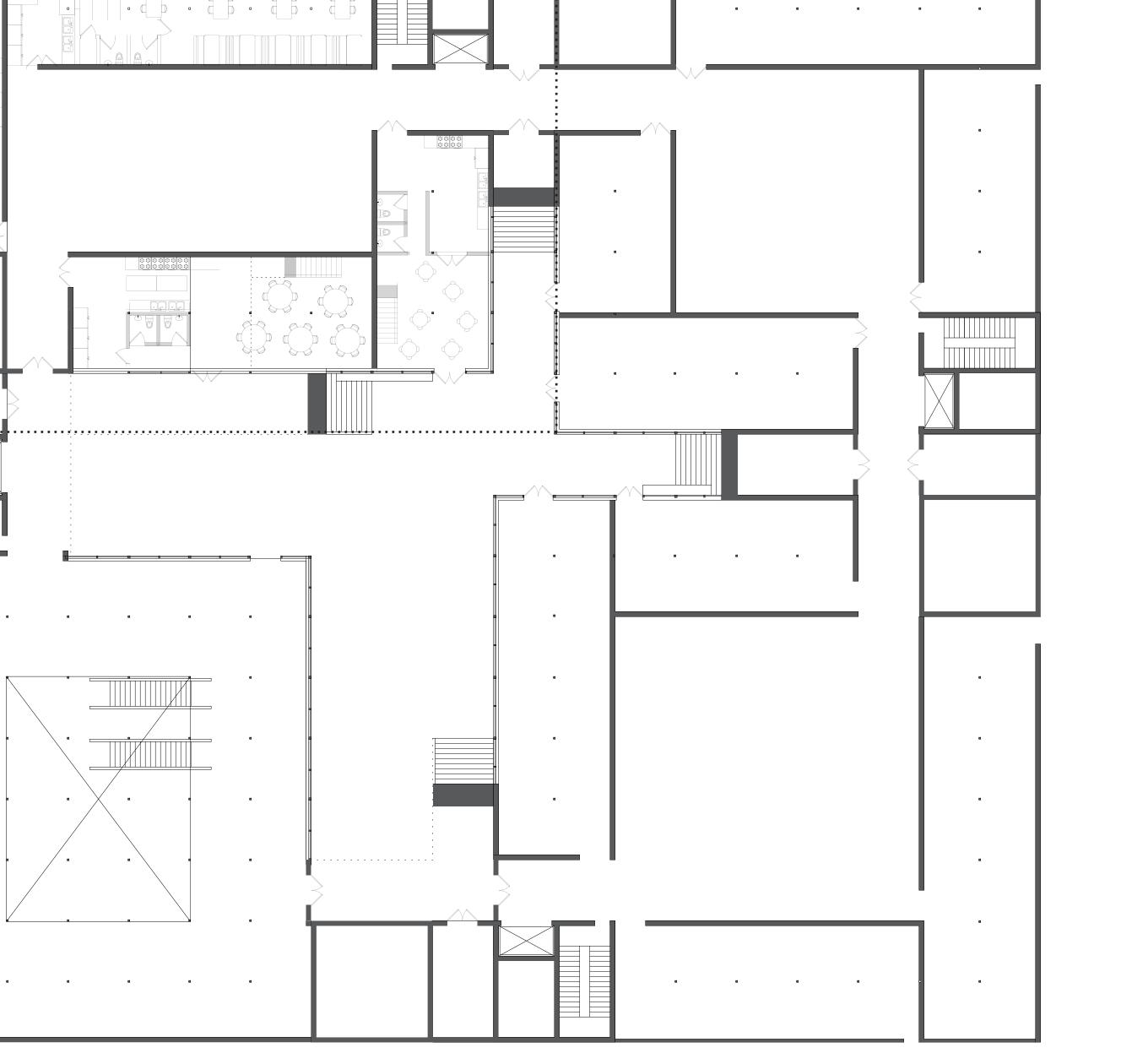


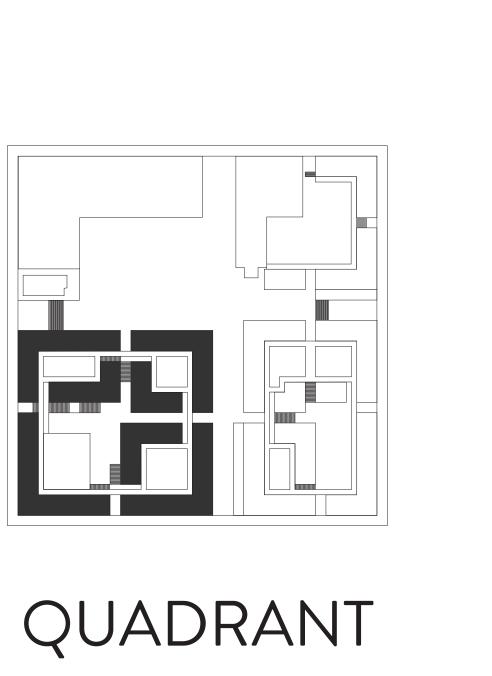


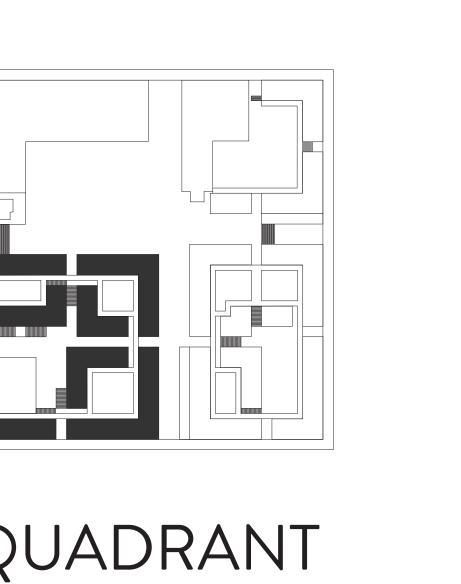


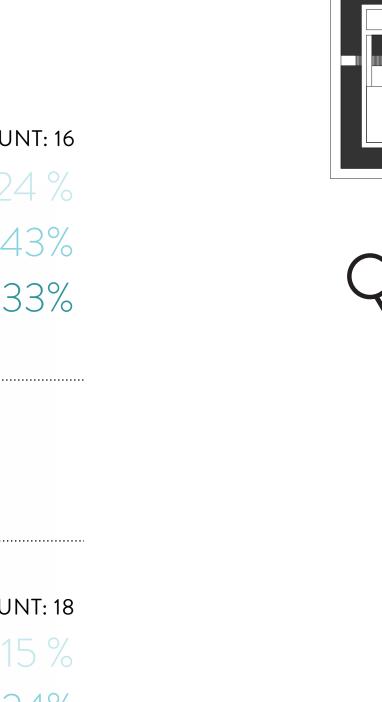




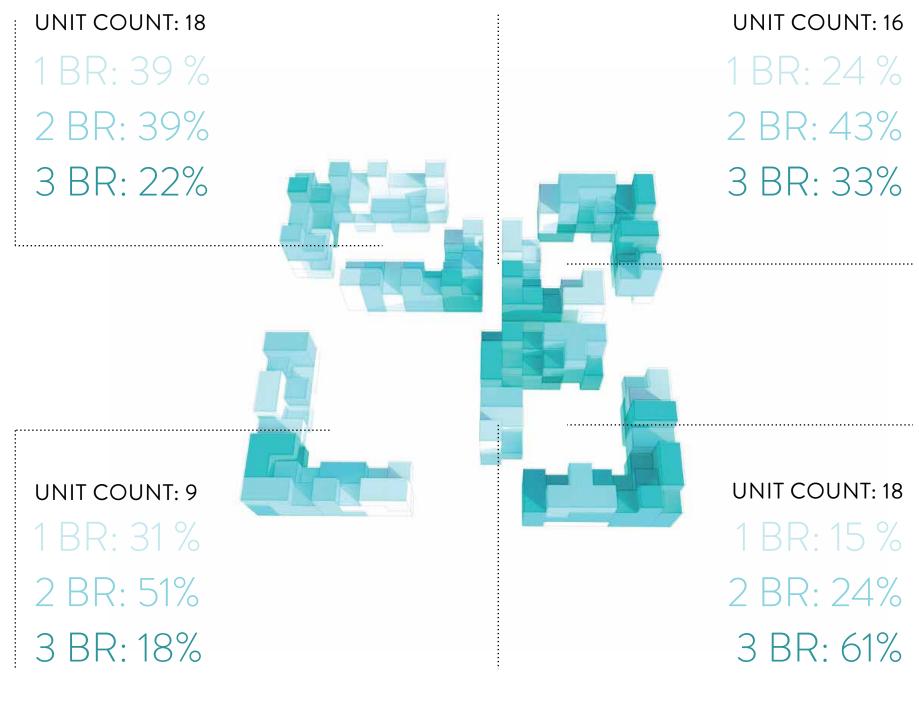


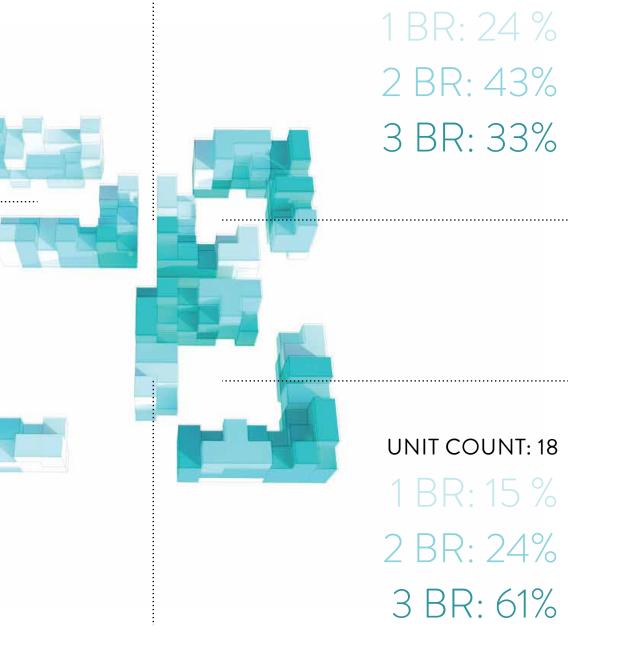


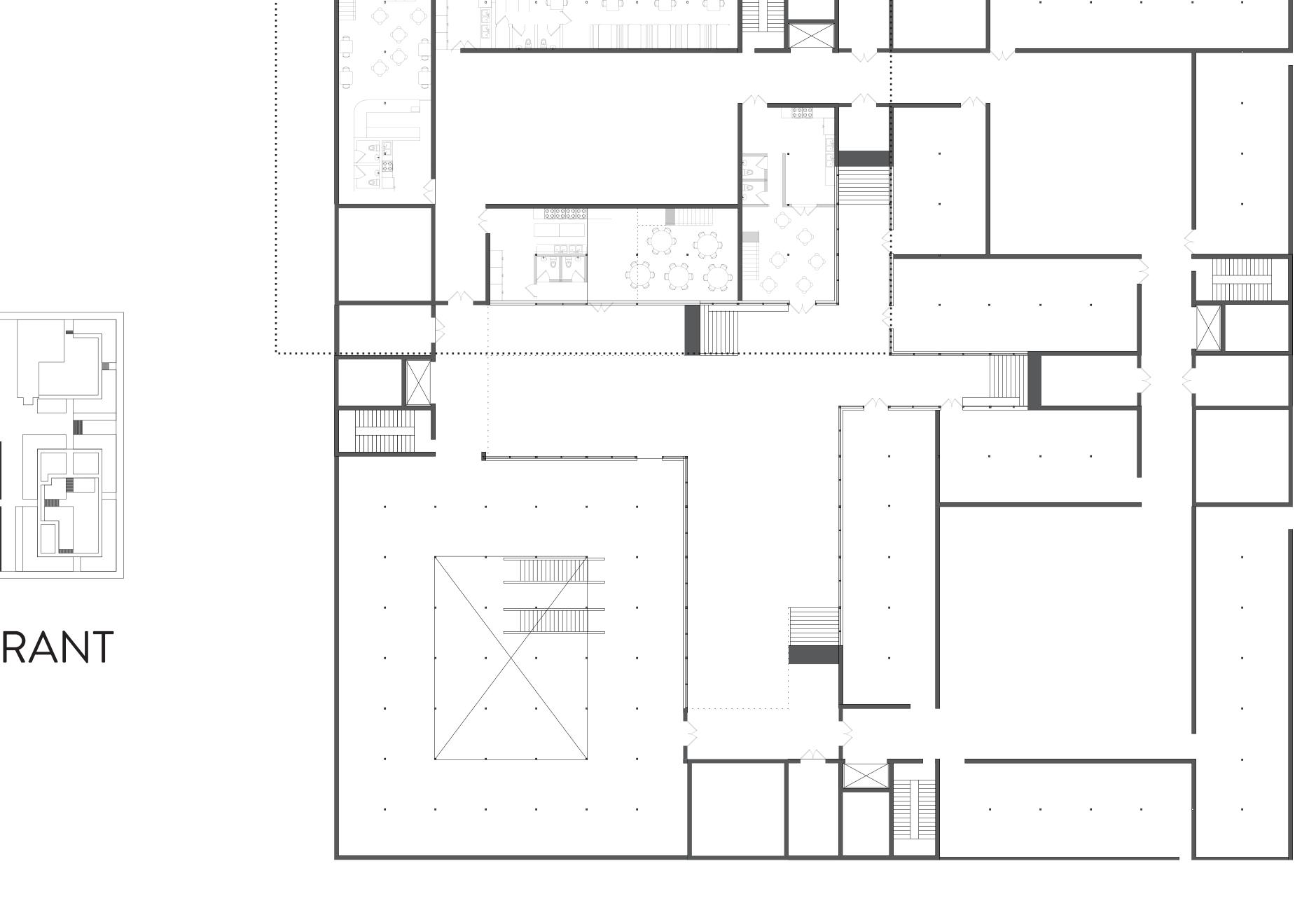


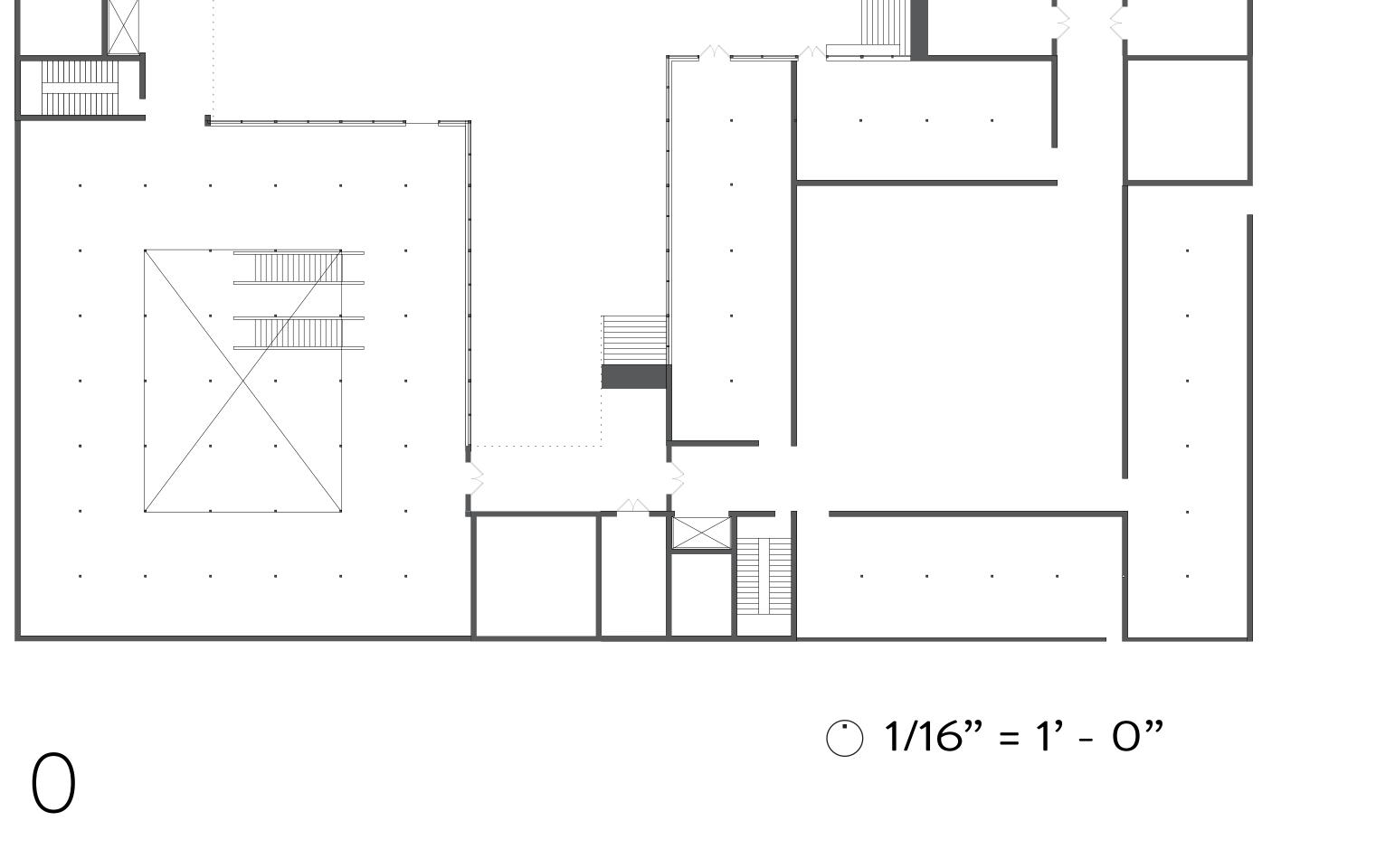


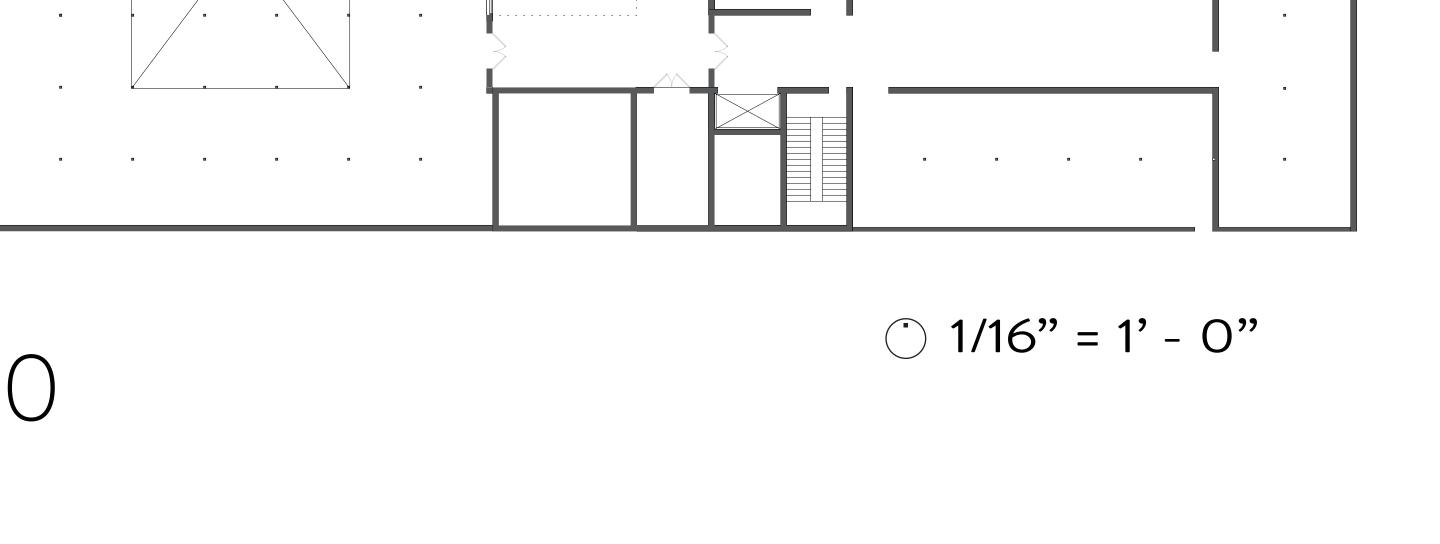
L: 32%



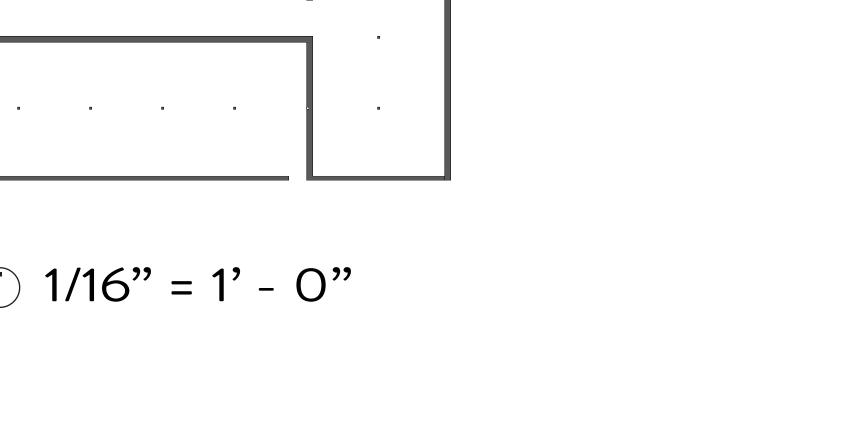








① 1/32" = 1' - 0"





# RALEIGH MATRIX:

## RE-PROGRAMMING THE URBAN NEIGHBORHOOD

Located between Raleigh's Fayetteville District, home to the city's skyscrapers and the Southeast District, a historically black neighborhood comprised mostly of single-family housing, the Raleigh Matrix is a vision that proposes to redefine the American urban fabric. While providing affordable housing is its primary purpose, the project transitions residents and visitors from the scheme was to use a matrix in providing a variety of housing units that unify around a flexible space in support of mixing social classes through community organization.



